

PAD SITE

PEARSALL, TEXAS

LOCATION: The property fronts the IH 35 frontage on the southeast side of

the IH 35 and FM 140 intersection in Pearsall.

SIZE: 1.157 Acres

UTILITIES: Electricity: Available

Sewer: Available Nearby

Water: Available Nearby

Gas: Available

Prospective buyers should retain an independent engineer to verify the location,

accessibility, and capacity of all utilities.

ZONING: C-3 General Business District

Prospective buyers should verify the zoning and permitted uses for this property

with the appropriate governing authority.

FLOOD PLAIN: Federal Emergency Management Agency maps do not appear to

indicate any floodplain on the property.

TOPOGRAPHY: The property is level and buildable.

EASEMENTS: Contact Broker

DEED

RESTRICTIONS: No Liquor – Beer and Wine Permitted



TRAFFIC COUNT: Texas Department of Transportation 2023 maps indicate 23,283

vehicles per day on IH 35, and 5,440 vehicles per day in FM 140.

DEMOGRAPHICS:

	1-mile	3-mile	5-mile
Population 2024 Estimate:	3,977	9,773	9,953
5 Year Projection:	4,025	9,889	10,071
Average Household			
Income:	\$63,386	\$70,477	\$71,003

Source: U.S. Bureau of the Census, 2020 Census of Population and Housing. ESRI forecasts for 2024 and 2029.

AREA

DEVELOPMENT: HEB, Frio Regional Hospital, Starbucks, and Tractor Supply are

all nearby.

POTENTIAL USE: Retail, Restaurant, and other commercial uses

INVESTMENT: \$982,778.94 or \$19.50 per SF

COMMENTS: \square Cross access with the corner

☐ Busiest intersection in Pearsall

☐ HEB shadow anchored

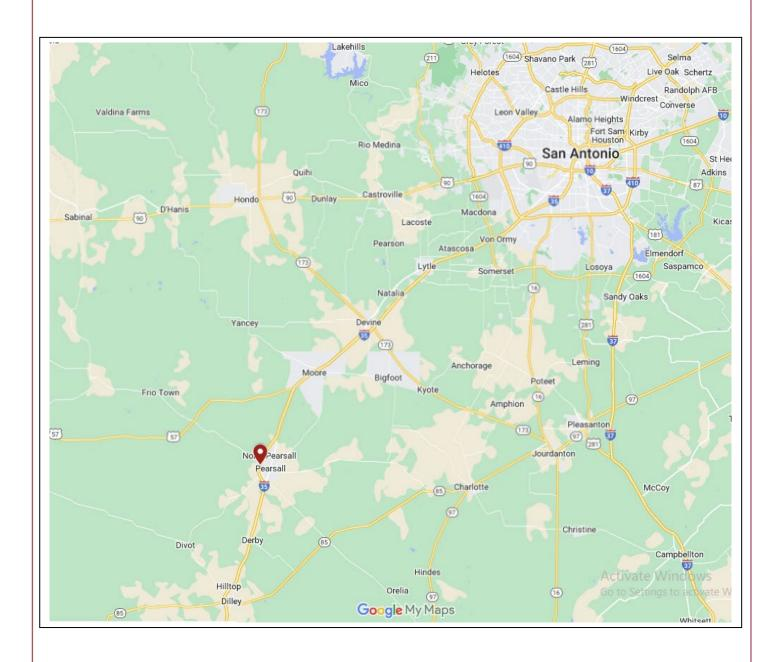
FOR INFORMATION CONTACT: MATT HOWARD or ELDON ROALSON, CCIM

Phone: (210) 496-5800 • Fax: (210) 496-5809 • Email: <u>mhoward@roalson.com</u> / <u>eldon@roalson.com</u>

www.roalson.com



Location Map





Aerial Map


IH-35 and FM 140 - Pearsall, TX

Texas, AC +/-



Boundary

Matt Howard





Aerial Map

IH-35 and FM 140 - Pearsall, TX

Texas, AC +/-



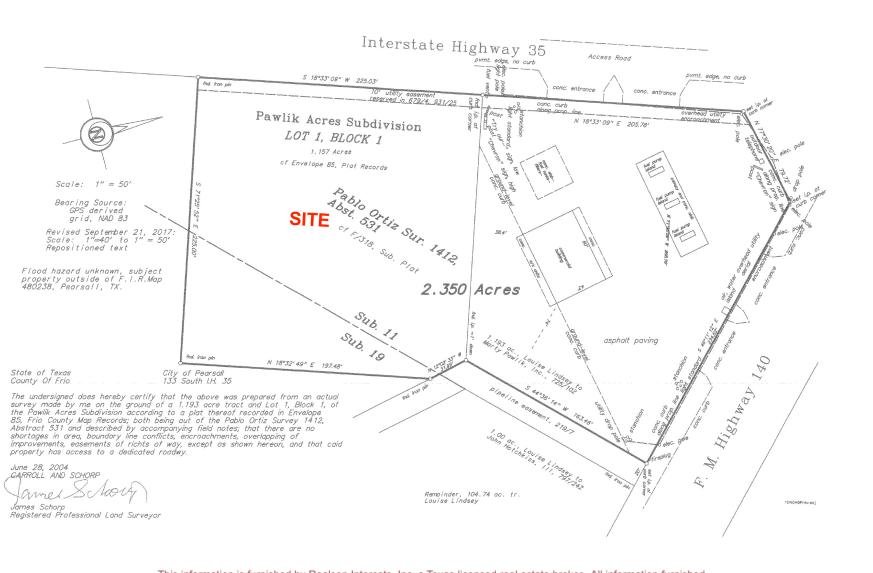
Boundary

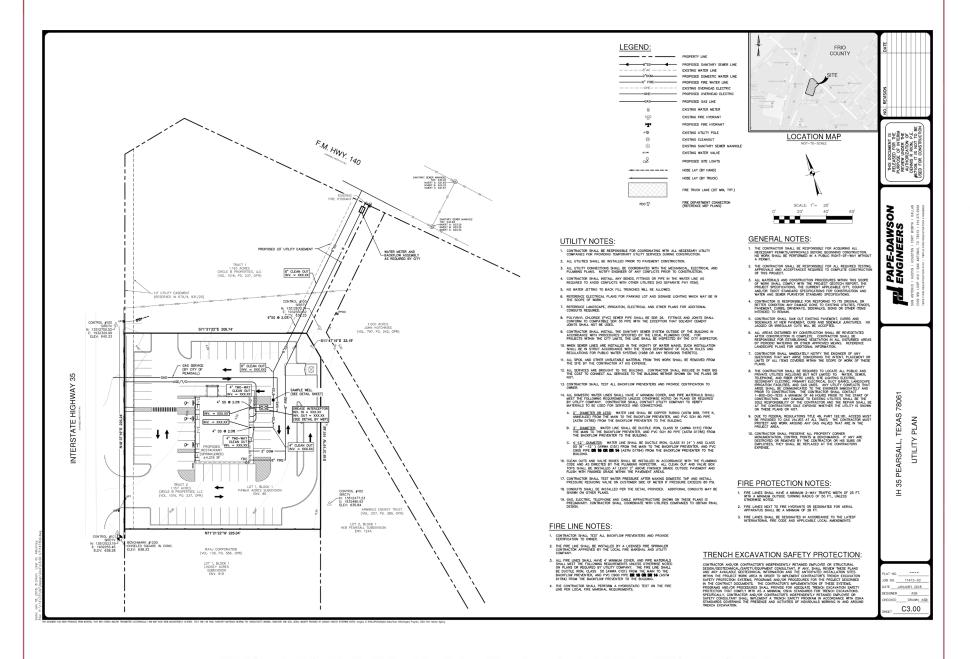
Matt Howard mhoward@roalson.com





Survey







DEMOGRAPHIC OVERVIEW

IH 35 AT FM 140, PEARSALL, TX

March 21, 2025

	1.0 Miles:	3.0 Miles:	5.0 Miles:
Population			
2020 Census	4.280	10,020	10,196
2024 Estimate	3,977	9,773	9,953 10,071
5 Year Projection	4,025	9,889	
Households			
2020 Census	945	2,945	3,027
2024 Estimate	964	3,019	3,099
5 Year Projection	994	3,110	3,192
2024 Population by Race			
White	34.2%	42.9%	43.0%
Black	3.6%	2.1%	2.1%
Asian or Pacific Islander	2.5%	1.5%	1.5%
American Indian	0.8%	0.9%	0.9%
2024 Population by Ethnicity			
Hispanic Origin	89.1%	84.4%	84.2%
2024 Total Housing Units			
Owner-Occupied	578	1,870	1,921
Renter-Occupied	386	1,149	1,178
Average Household Size	3.15	2.86	2.84
2024 Household Income			
Income \$ 0 - \$15,000	22.2%	15.1%	14.8%
Income \$ 15,000 - \$24,999	17.6%	13.3%	13.4%
Income \$ 25,000 - \$34,999	11.6%	6.8%	6.6%
Income \$ 35,000 - \$49,999	12.1%	12.4%	12.3%
Income \$ 50,000 - \$74,999	11.5%	13.6%	13.6%
Income \$ 75,000 - \$99,999	5.6%	14.8%	14.8%
Income \$ 100,000 - \$149,999	11.6%	18.9%	19.5%
Income \$ 150,000 - \$199,999	2.1%	1.5%	1.5%
Income \$200,000 +	5.6%	3.5%	3.5%
Average Household Income	\$63,386	\$70,477	\$71,003
Median Household Income	\$33,419	\$53,182	\$53,986
Per Capita Income	\$20,333	\$23,329	\$23,462

Source: U.S. Bureau of the Census, 2020 Census of Population and Housing. ESRI forecasts for 2024 and 2029.

PROPERTY DISCLOSURE STATEMENT

As to the subject property, Roalson Interests, Inc. ("Broker") makes no warranties, representations or guarantees regarding the structural integrity, soundness or suitability, for any purpose, of any improvements which may be located on the property. Furthermore, Broker makes no warranties, representations or guarantees regarding any prior uses of the property or the nature and condition of the property, including, without limitation, (1) the water, soil and geology and the existence of any environmental hazards or conditions thereon (including, but not limited to, the presence of underground storage tanks, asbestos, radon, contaminated soil or hazardous substances), or the property's compliance with any applicable laws rules or regulations regarding such substances; and (2) the compliance of the property or its operation (past, present or future) with any building codes, laws, ordinances or regulations of any government or other body.

Broker does not have the technical expertise to either determine whether any improvements are in compliance with ADA requirements or to advise a principal on the requirements of the ADA. You are advised to contact an attorney, contractor, architect, engineer or other qualified professional of your own choosing to determine to what degree, if at all, ADA impacts the subject property.

Regarding the above items, any potential PURCHASER will rely solely on its own investigation of the property. Any information provided or to be provided, with respect to the property by Broker was obtained from sources deemed reliable but is in no way warranted or guaranteed by Broker. Broker has not made any independent investigation or verification of such information, and does not make any representations as to the accuracy or completeness of such information.

BROKER: ROALSON INTERESTS, INC. BUILDING 2, SUITE 206 2338 NORTH LOOP 1604 W. SAN ANTONIO, TEXAS 78248



Information About Brokerage Services

2-10-2025

EQUAL HOUSING
OPPORTUNITY

Texas law requires all real estate license holders to give the following informa•on about brokerage services to prospec•ve buyers, tenants, sellers and landlords.

TYPES OF REAL ESTATE LICENSE HOLDERS:

- · A BROKER is responsible for all brokerage ac vi es, including acts performed by sales agents sponsored by the broker.
- A SALES AGENT must be sponsored by a broker and works with clients on behalf of the broker.

A BROKER'S MINIMUM DUTIES REQUIRED BY LAW (A client is the person or party that the broker represents):

- · Put the interests of the client above all others, including the broker's own interests;
- · Inform the client of any material informa on about the property or transac on received by the broker;
- · Answer the client's quesions and present any offer to or counter-offer from the client; and
- · Treat all pares to a real estate transace on honestly and fairly.

A LICENSE HOLDER CAN REPRESENT A PARTY IN A REAL ESTATE TRANSACTION:

AS AGENT FOR OWNER (SELLER/LANDLORD): The broker becomes the property owner's agent through an agreement with the owner, usually in a wri©en lis•ng to sell or property management agreement. An owner's agent must perform the broker's minimum du•es above and must inform the owner of any material informa•on about the property or transac•on known by the agent, including informa•on disclosed to the agent or subagent by the buyer or buyer's agent. An owner's agent fees are not set by law and are fully nego•able.

AS AGENT FOR BUYER/TENANT: The broker becomes the buyer/tenant's agent by agreeing to represent the buyer, usually through a wri©en representa•on agreement. A buyer's agent must perform the broker's minimum du•es above and must inform the buyer of any material informa•on about the property or transac•on known by the agent, including informa•on disclosed to the agent by the seller or seller's agent. A buyer/tenant's agent fees are not set by law and are fully nego•able.

AS AGENT FOR BOTH - INTERMEDIARY: To act as an intermediary between the par•es the broker must first obtain the wri©en agreement of *each party* to the transac•on. The wri©en agreement must state who will pay the broker and, in conspicuous bold or underlined print, set forth the broker's obliga•ons as an intermediary. A broker who acts as an intermediary:

- · Must treat all pares to the transace on impareally and fairly;
- · May, with the parles' wri©en consent, appoint a different license holder associated with the broker to each party (owner and buyer) to communicate with, provide opinions and advice to, and carry out the instruc•ons of each party to the transac•on.
- · Must not, unless specifically authorized in wriong to do so by the party, disclose:
 - o that the owner will accept a price less than the wri©en asking price;
 - o that the buyer/tenant will pay a price greater than the price submi©ed in a wri©en offer; and
 - o any confiden•al informa•on or any other informa•on that a party specifically instructs the broker in wri•ng not to disclose, unless required to do so by law.

AS SUBAGENT: A license holder acts as a subagent when aiding a buyer in a transac•on without an agreement to represent the buyer. A subagent can assist the buyer but does not represent the buyer and must place the interests of the owner first.

TO AVOID DISPUTES, ALL AGREEMENTS BETWEEN YOU AND A BROKER SHOULD BE IN WRITING AND CLEARLY ESTABLISH:

- · The broker's duees and responsibilies to you, and your obligaeons under the representaeon agreement.
- · Who will pay the broker for services provided to you, when payment will be made and how the payment will be calculated.

LICENSE HOLDER CONTACT INFORMATION: This no•ce is being provided for informa•on purposes. It does not create an obliga•on for you to use the broker's services. Please acknowledge receipt of this no•ce below and retain a copy for your records.

Roalson Interests, Inc.	0338503		(210)496-5800
Licensed Broker /Broker Firm Name or Primary Assumed Business Name	License No.	Email	Phone
Designated Broker of Firm	License No.	Email	Phone
Eldon Roalson	214067	eldon@roalson.com	(210)445-5858
Licensed Supervisor of Sales Agent/	License No.	Email	Phone
Associate Matthew Howard	603462	mhoward@roalson.com	(210)865-4411
Sales Agent/Associate's Name	License No.	Email	Phone
Buyer/Ten	ant/Seller/Landlo	rd Initials Date	